

COMPARISON OF DIURNAL BIRDS OF PREY COMMUNITY BETWEEN NATURAL AND ANTHROPIZED ENVIRONMENTS IN HIGHLAND GRASSLANDS OF RIO GRANDE DO SUL, BRAZIL

Jonas Claudiomar Kilpp¹*, Martin Sander¹, Gabriela Elisa Dal Pizzol^{2,3} & Erli Schneider Costa¹

¹ Universidade Estadual do Rio Grande do Sul, Programa de Pós-Graduação em Ambiente e Sustentabilidade, Rua Assis Brasil, 842, CEP: 95400-000, São Francisco de Paula, RS, Brazil

²Projeto Coronatus, Rua Quinze de Novembro, 415, CEP: 99010-090, Passo Fundo, RS, Brazil

³ Universidade de Passo Fundo, Programa de Pós-Graduação em Bioexperimentação, BR 285, Bairro São José, CEP: 99052-900, Passo Fundo, RS, Brazil

E-mails: jonekilpp@hotmail.com (*corresponding author); marsanivo@yahoo.com.br; gabipizzol21@gmail.com; erli-costa@uergs.edu.br

Abstract: The highland grasslands, characteristic of the mountain region of the state of Rio Grande do Sul, have been used historically for several commercial purposes, including extensive livestock, forestry, and agriculture. The biodiversity has a high endemism, but there is a lack of studies on various animal and plant groups. Birds of prey are a great group to assess environmental quality, as they are top predators. This study aimed to test if the diurnal birds of prey community is changing due to the replacement of native grasslands by other human economic activities. We surveyed birds of prey at 12 sampling points from August 2018 to June 2019, including protected grasslands and livestock grasslands, agricultural, and forestry areas. We obtained 1,582 records of birds of prey of 17 species, and the highest richness and number of records, were obtained in the protected grasslands (17 spp.; 393 records) and livestock grasslands (15 spp.; 434 records), followed by agriculture (13 spp.; 418 records) and forestry areas (9 spp.; 337 records). There was a significant difference in the richness of birds of prey in the protected grasslands, livestock grasslands and agriculture areas over the forestry areas. In the number of records, there was a significant difference is and agriculture areas over forestry areas. This study showed that the conversion of native grassland areas, mainly by forestry, affects the composition of the diurnal birds of prey community, especially the rarest and most endangered species.

Keywords: Conservation; Forestry; Land use change; Open landscapes; Raptor assemblage.

INTRODUCTION

The highland grasslands of southern Brazil integrate the Atlantic Forest biome. It is present in large extensions, interspersed with mosaics of Araucaria forests, marshes, and peat bogs (Boldrini 2009a, 2009b). They are currently under great impact and undergoing drastic changes due to the rapid and continuous replacement, de-characterization, and fragmentation of their environments (Boldrini 2009a). These environments were used since the early 18th century for extensive livestock and are currently being replaced by other economic activities such as forestry and agriculture (Boldrini 2009a, 2009b, Overbeck *et al.* 2009). Forestry is considered the most important threat to the birdlife of that region (Fontana *et al.* 2009). It is a recent economic activity in the highland grasslands, beginning around 1975 (Bristot 2001) and which received a great economic incentive to supply the wood and cellulose industry (Bristot 2001, Boldrini 2009b). At the same time, the use of agricultural monocultures began to advance over the highland grasslands, such as apple, potato, corn, and soy crops (Fontana *et al.* 2009, Overbeck *et al.* 2009). Bilenca and Miñarro (2004), consider agricultural mechanization a relevant factor in the loss of environments for open field birds.

Many taxonomic groups are still poorly sampled in this region (Pillar *et al.* 2009). Among the studied groups, it is known that the highland grasslands have a high number of endemic species of plants (Boldrini 2009a) and a high number of bird species (Fontana *et al.* 2009), many of them considered threatened of extinction (Fontana *et al.* 2008, 2009).

Birds of prey are cosmopolitan animals that occupy various environments (Sick 1997). They are generally top predators, sensitive to environmental changes and, consequently, excellent indicators of environmental quality (Newton 1979, Sergio et al. 2005). In the state of Rio Grande do Sul, 64 species have already been recorded: 35 are represented by eagles or hawks, 11 by falcons, 14 by owls, and four by vultures (Franz et al. 2018). Among the diurnal species that inhabits open fields, 23 have already been recorded in the highland grasslands of Rio Grande do Sul (Voss et al. 1998, Petersen et al. 2011, Zilio et al. 2013, Chiarani & Fontana 2019, WikiAves 2019). It is important to say that some of them depend exclusively on these environments, not tolerating drastic changes due to anthropogenic changes (Bencke et al. 2003).

In this context, we aimed to analyze whether the diurnal birds of prey community is being affected by the anthropic changes that occur in the highland grasslands landscape of southern Brazil. We hypothesize the decrease in the richness and detections of birds of prey from open fields to areas with anthropic changes. Considering the change in the landscape caused by the replacement of open field environment with forestry, we evaluated whether forest birds of prey species occupy this environment.

MATERIAL AND METHODS

Study area

We conducted the study in the municipality of São Francisco de Paula (29°23'S; 50°23'W), northeast of Rio Grande do Sul, Brazil (Figure 1). The predominant environment of the region is the mosaic of highland grasslands with Araucaria forests (Boldrini 2009b). The climate is of the Cfb type (temperate climate, with mild summer), according to the Köpen classification. Precipitation is well distributed, with an annual average ranging from 1900 to 2200 mm (Alvares *et al.* 2013).

To carry out the study, we considered the main categories of land use in formerly open landscapes in São Francisco de Paula: "non-forest natural formation", "planted forest," and "agriculture" (MapBiomas 2020). The sum of the areas occupied by these categories in 2018 corresponded to 70,6 % of the municipality's total area (MapBiomas 2020), 326,571 ha (IBGE 2019). We renamed the three classes above as described below, reclassifying the category "natural non-forest formation" to two types of native grasslands: (1) protected grasslands - native open fields inserted in protected areas, with uses defined by law (Rio Grande do Sul 2016); (2) livestock grasslands - native open fields on private properties, used for extensive livestock; (3) Agricultural areas - areas originally covered by fields, replaced by agricultural monocultures, such as potatoes, soybeans, and corn; (4) Forestry areas - areas originally covered by fields, now covered by exotic forests, especially American pine (Pinus spp.).

Design, method and sampling effort

The definition of the sampling units occurred by research through MapBiomas database (2020) and satellite images (Google Earth 2018) to identify areas for each category (Table 1). We evaluated all sampling units in a pilot field and identified elevated positions for observation, with a vision of at least 500 m in all directions (Granzinolli & Motta-Junior 2010). For each environment category, we selected three sample units, totaling 12 observation points. Subsequently, we performed

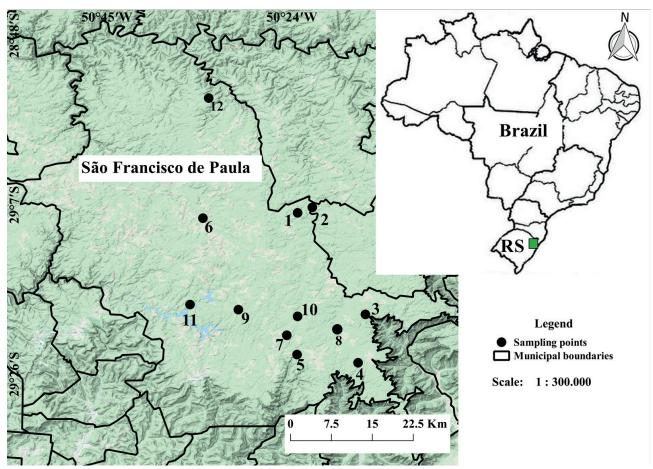


Figure 1. The 12 sampling points (black dots) in the municipality of São Francisco de Paula, Rio Grande do Sul, Brazil.

four field campaigns, one per climatic season: winter (August 19 to September 9, 2018), spring (November 17 to December 5, 2018), summer (February 27 to March 15, 2019), and autumn (04 to 19 June 2019), totaling 48 samples. We recorded birds of prey using the fixed point observation technique (Blondel *et al.* 1970), with a daily sampling totaling six hours of observation (9:00 h to 15:00 h), favoring the detection of birds of prey with less abundance (Granzinolli & Motta-

Point	Locality	Latitude/Longitude	Environment
1	Parque Estadual do Tainhas 1	29°8'6.22"S, 50°23'21.16"W	PG
2	Parque Estadual do Tainhas 2	29°7'28.97"S, 50°21'41.29"W	PG
3	Estação Ecológica Aratinga	29°19'36.72"S, 50°15'39.18"W	PG
4	10 Km northwest of CPCN Pró-Mata	29°25'5.70"S, 50°16'29.30"W	LG
5	Morro do Cavalo	29°24'9.81"S, 50°23'24.94"W	LG
6	Lajeado Grande	29°8'42.07"S, 50°34'3.92"W	LG
7	RS 484/020	29°21'58.60"S, 50°24'34.90"W	AG
8	Casa Branca	29°22'32.64"S, 50°17'54.98"W	AG
9	RS 110	29°19'4.31"S, 50°30'4.90"W	AG
10	RS020	29°20'12.48"S, 50°23'5.48"W	FO
11	Blang	29°18'59.48"S, 50°34'51.97"W	FO
12	Cazuza Ferreira	28°56'23.32"S, 50°32'32.21"W	FO

Table 1. Sampling units (*datum* SIRGAS2000) in the municipality of São Francisco de Paula. PG – grasslands in protected areas; LG – grasslands with extensive livestock; AG – agriculture; FO – forestry.

72 | Birds of prey community in highland grasslands

Junior 2010). Records were performed directly, audibly, and visually. We sampled on sunny days so that all points had the same lighting conditions respected. We followed the species nomenclature according to Piacentini *et al.* (2015).

Statistical analysis

We presented richness, frequency of occurrence, and the number of records per environment using descriptive statistics. To evaluate sampling effectiveness, we used Chao 1 richness estimator with the analyses performed using the software EstimateS 9.1.0 (Colwell 2013). We compared environments trough richness and the number of raptor records by ANOVA/MANOVA tests and posthoc tests by Tukey in the SPSS software (IBM Corporation Released 2017). Additionally, we compare seasonality using one-way ANOVA in R environment (R 3.5.1, R Development Core Team 2018), with vegan 2.5-6 package (Oksanen *et al.* 2015). We describe and analyze the richness of the raptor community between environments, relating the presence/absence of species. To verify the pattern of distribution of birds of prey in the different sampled environments, we used principal coordinates analysis (PCoA) in the software Past 3.26 (Hammer *et al.* 2001). For all tests, we considered the level of significance of p < 0.05.

RESULTS

We performed 288 hours of sampling, resulting in 1,582 records of 17 species (26.6 % of the birds of prey richness from the Rio Grande do Sul state), distributed in three families (Table 2). The species accumulation curve did not show complete stabilization, with approximately 94 % of the species estimated by Chao 1 (18.09 \pm 0.25) (Figure 2).

Table 2. Birds of prey detected by environment in São Francisco de Paula municipality (Rio Grande do Sul). R – records; FR – frequency of occurrence; PG – grasslands in protected areas; LG – grasslands with extensive livestock; AG – agriculture; FO – forestry; NI – unidentified. ^{CR} (Critically endangered) - BirdLife International 2016, Rio Grande do Sul 2014; ^{NT} (Near threatened) – Rio Grande do Sul 2014.

	PG		LG		AG		FO		Total	
Family/ species	R	FR	R	FR	R	FR	R	FR	R	FR
Cathartidae										
Cathartes aura	65	5.42	70	5.83	49	4.08	59	4.92	243	5.06
Coragyps atratus	127	10.58	145	12.08	148	12.33	124	10.33	544	11.33
Sarcoramphus papa $^{ m NT}$	1	0.08	-	-	-	-	-	-	1	0.02
Accipitridae										
Elanus leucurus	2	0.17	1	0.08	4	0.33	-	-	7	0.15
Circus buffoni	1	0.08	8	0.67	7	0.58	2	0.17	18	0.38
Heterospizias meridionalis	21	1.75	14	1.17	26	2.17	-	-	61	1.27
Urubitinga urubitinga	1	0.08	-	-	-	-	1	0.08	2	0.04
Urubitinga coronata ^{CR}	3	0.25	3	0.25	-	-	-	-	6	0.13
Rupornis magnirostris	10	0.83	15	1.25	18	1.50	20	1.67	63	1.31
Geranoaetus albicaudatus	6	0.50	17	1.42	1	0.08	-	-	24	0.50
Geranoaetus melanoleucus ^{NT}	13	1.08	5	0.42	9	0.75	-	-	27	0.56
Buteo brachyurus	3	0.25	3	0.25	-	-	-	-	6	0.13
Falconidae										
Caracara plancus	50	4.17	73	6.08	71	5.92	55	4.58	249	5.19
Milvago chimachima	13	1.08	19	1.58	5	0.42	19	1.58	56	1.17
Milvago chimango	27	2.25	22	1.83	52	4.33	47	3.92	148	3.08
Falco sparverius	39	3.25	23	1.92	15	1.25	2	0.17	79	1.65
Falco femoralis	2	0.17	4	0.33	2	0.17	-	-	8	0.17
NI	9	0.75	12	1.00	11	0.92	8	0.67	40	0.83

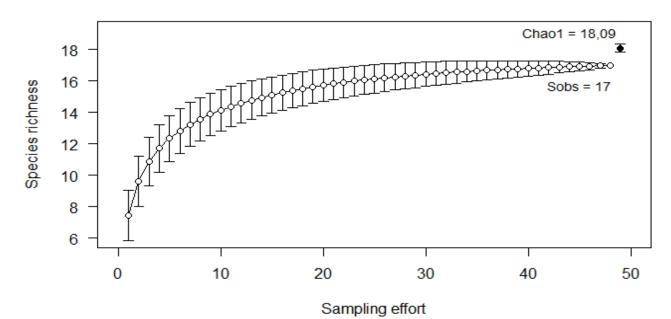


Figure 2. Accumulation curve (± SD) and Chao 1 richness estimator for the diurnal birds of prey community in the 48 samples, São Francisco de Paula, Brazil: Sobs = species observed.

The most recorded bird of prey was *Coragyps atratus* (Cathartiformes, Cathartidae), with 544 records, and the least common species was *Sarcoramphus papa* (Cathartiformes, Cathartidae) with one record (Table 2). Protected grasslands had the highest richness (N = 17; 100 % of the species recorded), and livestock grasslands had the highest number of birds of prey records, totaling 434 records (Figure 3, Table 3).

MANOVA demonstrated an effect of changes in environment on the richness and number of records of diurnal birds of prey [Pillai = 0.564; Z (6.88) = 5.764; p < 0.001]. Subsequent one-way ANOVA showed the effect in relation to richness [Z (3.44) = 12.106; p < 0.001] and the number of records [Z (3.44) = 4.757; p = 0.006]. Considering the species richness, one-way ANOVA showed a significant difference between the protected grasslands and forestry (p < 0.0001); livestock grasslands and forestry (p < 0.0001); agriculture areas and forestry (p = 0.0061). Regarding the number of records, one-way ANOVA showed a significant difference between livestock grasslands and forestry (p = 0.0052); agriculture areas and forestry (p = 0.0272). There was no significant difference in the other comparisons (Figure 3).

Three species were observed exclusively in grasslands areas: S. papa (only in protected grasslands), Urubitinga coronata (Accipitriformes, Accipitridae), and Buteo brachyurus (Accipitriformes, Accipitridae). The species Urubitinga urubitinga (Accipitriformes, Accipitridae) was recorded on two occasions: once in a protected grassland (August 29, 2018) and once in a forestry area (June 9, 2019). We did not observe these four species in agriculture areas. In the forestry areas, we did not detect the species S. papa, Elanus leucurus (Accipitriformes, Accipitridae), *Heterospizias* meridionalis (Accipitriformes, Accipitridae), U. coronata. Geranoaetus albicaudatus (Accipitriformes, Accipitridae), Geranoaetus melanoleucus (Accipitriformes,

Table 3. Richness and number of birds of prey records by environment in the municipality of São Francisco de Paula. PG - grasslands in protected areas; LG - grasslands with extensive livestock; AG - agriculture; FO - forestry.

Environment	Richness (total / mean by sampling)	Number of records (total / mean by sampling)
PG	17 / 8.4	393 / 32.8
LG	15 / 8.3	434 / 36.2
AG	13 / 7.5	418 / 34.8
FO	9 / 5.7	337 / 28.1

Accipitridae), *B. brachyurus*, and *Falco femoralis* (Falconiformes, Falconidae). In the principal coordinates analysis (PCoA), we observed the total separation of protected grasslands about forestry areas and partial overlap of agriculture areas and livestock grasslands about protected grasslands, more evident in this last comparison. Axis 1 explained 23.9 % of the variation, and axis 2 explained 15.6 % of the distribution of birds of prey recorded in this study (Figure 4).

Regarding seasonality, one-way ANOVA showed that there was no significant difference between the seasons (p > 0.99). Still, we observed

the highest richness of birds of prey in autumn and winter (16 species), followed by spring (13 species) and summer (11 species). The high number of birds of prey records occurred in spring (28.1 %), followed by winter (26.8 %), summer (22.7 %), and autumn (22.4 % of the total records).

We recorded three threatened or nearly threatened species for the state of Rio Grande do Sul, *U. coronata* ("critically endangered"), *G. melanoleucus*, and *S. papa* (both in the "near threatened" category) (Rio Grande do Sul 2014).

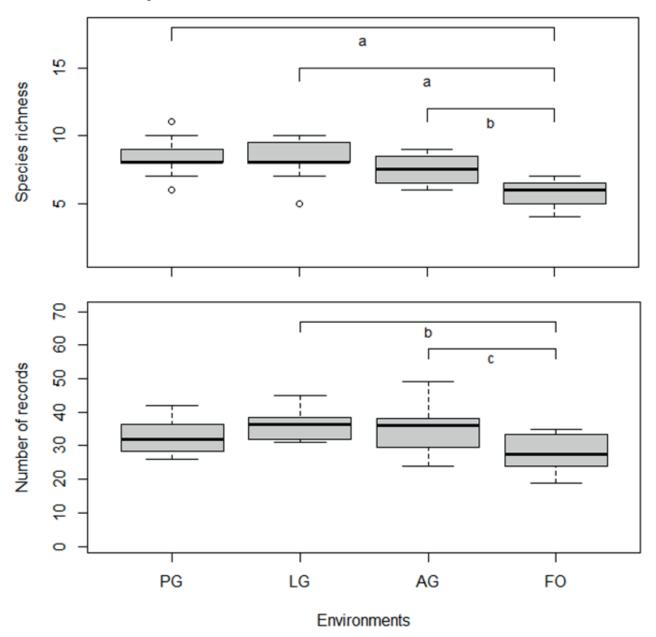
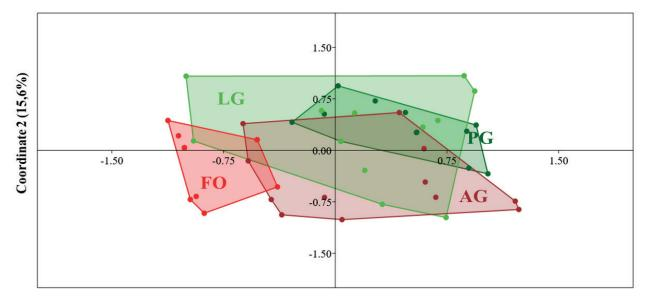


Figure 3. Comparison of richness and number of birds of prey records by environment in the municipality of São Francisco de Paula (a – p < 0.0001; b – p < 0.01; c – p < 0.05). PG - grasslands in protected areas; LG - grasslands with extensive livestock; AG - agriculture; FO - forestry.



Coordinate 1 (23,9%)

Figure 4. Principal Coordinates Analysis of diurnal birds of prey registered in São Francisco de Paula municipality, Rio Grande do Sul, Brazil. PG - grasslands in protected areas; LG - grasslands with extensive livestock; AG - agriculture; FO - forestry.

DISCUSSION

The native grasslands, both protected and livestock grasslands, have a greater richness of diurnal birds of prey than monocultures, especially forestry areas. Some studies have proven the modification or loss of part of the bird's diversity in commercial plantations or areas invaded by Pinus (Allan et al. 1997, Zurita et al. 2006). Our study showed a decrease of 47.05 % in the richness of the forestry areas in comparison to protected grasslands. Only Rupornis magnirostris (Accipitriformes, Accipitridae), considered a habitat generalist (Belton 1994), had a higher number of records in the areas of forestry than in the other environments (Table 2). Of the other eight species present in forestry areas, six of them were among the most frequent birds of prey in this study: C. atratus, Cathartes aura (Cathartiformes, Cathartidae), Caracara plancus (Falconiformes, Falconidae), Milvago chimango (Falconiformes, Falconidae), Milvago chimachima (Falconiformes, Falconidae) and Falco sparverius (Falconiformes, Falconidae). Contrary to our expectation, we did not see the addition of new species of forest birds of prey in the tree plantations.

We did not find a significant difference in the richness and number of birds of prey records between protected grasslands and livestock grasslands, in part, because the protected areas of the study region are partly inserted in private properties, where livestock farming also occurs. Due this, these areas' similarity indicates that possibly these birds are not under pressure in those kinds of rural areas outside protected areas, especially in large fields extensions like those that we sampled in this study. The use of native fields for livestock is considered the economic activity with the least impact for birds in southeastern South America, since performed moderately, with, for example, a reduced number of animals per hectare (Develey *et al.* 2008, Fontana *et al.* 2009, Azpiroz *et al.* 2012, Dotta *et al.* 2015, Fontana *et al.* 2016).

The number of birds of prey records was higher in agriculture areas than in protected grasslands, which can be explained by the increase in the number of records of two raptors considered opportunists, *C. plancus*, and *M. chimango* (Pedrana *et al.* 2008). Birds of prey respond in different ways to changes in their environments, and in some situations, they can be positively associated with agricultural areas (Shrag *et al.* 2009). In our case, the number of recordings of *M. chimango* in agriculture and forestry areas was higher than in the grassland areas. This species is considered tolerant of environmental changes, increasing its density, especially in plowed agricultural fields (Belton 1994, Sick 1997, Leveau & Leveau 2002). In a single moment, we observed 28 individuals foraging in the soil in a recently harvested potato crop (March 11, 2019).

Regarding the rare or endangered species recorded in the study, U. coronata and S. papa were observed only in native grasslands (being that S. papa was seen only in protected grasslands Estação Ecológica Aratinga). A globally _ endangered species (BirdLife International 2016), U. coronata lives in open environments such as grasslands, savannahs, and mountainous areas (Collar et al. 1992, Sick 1997). The highland grasslands are the last area of occurrence of U. coronata in the state of Rio Grande do Sul (Bencke et al. 2003), demonstrating the importance of the study region for the conservation of the species. *G. melanoleucus* has been recorded in three types of environment, except for forestry areas, which corroborates other studies that mention that this species has some plasticity and can be found in agricultural areas (Bierregaard Jr. 1998, López et al. 2017).

Grasslands are among the most altered and threatened ecosystems in the world, due to the big difference between habitat loss and low degree of protection (Henwood 2010, Azpiroz et al. 2012). About 1 % of grassland areas in southeastern South America have some protection (Henwood 2010). Considering only the last 19 years (2000 to 2018), the municipality of São Francisco de Paula had a reduction of 24.2 % in the areas of grasslands (from 197,800 ha to 149,814 ha). Accordingly, there was an increase of 539 % of agricultural areas (4,352 ha to 23,467 ha) and 379 % of forestry areas (12,629 ha to 47,883 ha) (MapBiomas 2020). This substitution has been occurring due to the slow abandonment of livestock activity in the region, which is not economically profitable, compared to the agricultural and forestry sectors, which are more lucrative and with high investment (Bristot 2001, Fontana et al. 2009, Overbeck et al. 2009).

In this study, we demonstrate that the diurnal birds of prey community are negatively affected through the replacement of native grasslands by commercial pine plantations. In forestry areas, the richness was almost half than the one found in native fields in protected areas, mainly composed of generalist species. We did not observe a significant loss of richness in the agricultural areas, but we draw attention to the absence of threatened species, such as *U. coronata*. The similar richness seen in protected grasslands and livestock grasslands demonstrates that extensive livestock farming does not affect the diurnal birds of prey raptor community. However, the slow abandonment of this economic activity in private properties and the current pace of replacement of native fields by monocultures can result in excessive fragmentation of grassland areas in the near future. This also reinforces the importance of the maintenance and expansion of existing protected areas and encourage the creation of new ones in the highland grasslands.

ACKNOWLEDGMENTS

We thank to Secretaria do Meio Ambiente e Infraestrutura and Instituto Chico Mendes de Conservação da Biodiversidade for the authorization to access the protected areas (SEMA 20/2018; ICMBio 64147-1). The ICMBio team in the Floresta Nacional de São Francisco de Paula, especially Edenice Brandão Avila de Souza, MicheleKnob Koch, and Arcelino Pereira de Moraes for their attention and assistance in the activities. The SEMA / RS team, in particular Ketulyn Füster Marques, Vanessa Pruch Castro Oliveira, Fabiana Pinto Bertuol, and Edison Claudiomiro Mücke da Rosa all support and logistics in the activities carried out in the Parque Estadual do Tainhas and at the Estação Ecológica Aratinga. To landowners who allowed access to their properties to carry out this research. To Marcelo Menezes for the partnership in the field activities. To Pedro Scherer Neto, Francielle Paulina de Araújo, Ricardo Silva Pereira Mello, Sara Miranda Almeida and the reviewers from OA for valuable corrections and suggestions to the manuscript.

REFERENCES

Allan, D. G., Harrison, J. A., Navarro, R. A., Van Wilgen, B. W., & Thompson, M. W. 1997. The impact of commercial afforestation on bird populations in Mpumalanga province, South Africa - Insights from bird-atlas data. Biological Conservation, 79, 173–185. DOI: 10.1016/S0006-3207(96)00098-5

Alvares, C. A., Stape, J. L., Sentelhas, P. C.,

Gonçalves, J. L. M., & Sparovek, G. 2013. Köppen's climate classification map for Brazil. Meteorologische Zeitschrift, 22 (6), 711–728. DOI: 10.1127/0941-2948/2013/0507

- Azpiroz, A. B., Isach, J. P., Dias, R. A., Di Giacomo,
 A. S., Fontana, C. S., & Palarea, C. M. 2012.
 Ecology and conservation of grasslands birds in southeastern South America: a review.
 Journal of Field Ornithology, 83 (3), 217–246.
 DOI: 10.111/j.1557-9263.2012.00372
- Belton, W. 1994. Aves do Rio Grande do Sul: Distribuição e biologia. São Leopoldo: Editora UNISINOS: p. 584.
- Bencke, G. A., Fontana, C. S., Dias, R. A., Maurício,
 G. N., & Mähler Jr., J. K. F. 2003. Aves. In: Fontana,
 C. S., Bencke, G. A. & Reis, R. E. (Eds.), Livro
 Vermelho Da Fauna Ameaçada de Extinção No
 Rio Grande Do Sul. pp. 189–480, Porto Alegre:
 EDIPUCRS.
- Bierregaard Jr., R. O. 1998. Conservation status of birds of prey in the South American tropics. Journal of Raptor Research, 32 (1), 19–27.
- Bilenca, D., & Miñarro, F. 2004. Identificación de Áreas Valiosas de Pastizal en las Pampas y Campos de Argentina, Uruguai y Sur de Brasil. Buenos Aires: Fundación Vida Silvestre Argentina: p. 323.
- BirdLifeInternational.2016. *Buteogallus coronatus*: The IUCN Red List of Threatened Species. Retrieved on 21 August, 2019, from https://www. iucnredlist.org/species/22695855/93530845.
- Blondel, J., Ferry, C. & Frochol, B. 1970. La méthode des indices ponctuels d'abondance (I.P.A.) ou des relevés d'avifaune par "stations d'écoute." Alauda, 38, 55–71.
- Boldrini, I. I. 2009a. A Flora dos Campos do Sul do Brasil. In: Pillar, V. D. P., Müller, S. C., Castilhos,
 Z. M. S. & Jacques A.V.Á. (Eds.), Campos Sulinos: Conservação e Uso Sustentável Da Biodiversidade. pp. 63–77, Brasília: MMA.
- Boldrini, I. I. 2009b. Biodiversidade dos Campos do Planalto das Araucárias. Brasília: MMA: p. 240.
- Bristot, A. 2001. Planalto das Araucárias um ecossistema em perigo de extinção? Agroecologia e Desenvolvimento Rural Sustentável, 2 (4), 24—31.
- Chiarani, E., & Fontana, C. S. 2019. Birds of Parque Estadual do Tainhas, an important protected area of the highland grasslands of Rio Grande

do Sul, Brazil. Papéis Avulsos de Zoologia, 59, 1–14. DOI: 10.11606/1807-0205/2019.59.34

- Collar, N. J., Gonzaga, L. P., Krabbe, N., Madroño Nieto, A., Naranjo, L. G., Parker III, T. A., & Wege, D. C. 1992. Threatened birds of the Americas: The ICBP/IUCN Red Data Book, 3rd ed. Cambridge: International Council for Bird Preservation: p. 1150.
- Colwell, R. K. 2013. EstimateS: statistical estimation of species richness and shared species from samples. Version 9. Retrieved on 19 June, 2020, from http://purl.oclc.org/estimates.
- Develey, P., Setubal, R. B., Dias, R. A. & Bencke, G. A. 2008. Conservação das aves e da biodiversidade no bioma Pampa aliada a sistemas de produção animal. Revista Brasileira de Ornitologia 16 (4), 308–315.
- Dotta, G., Phalam, B., Silva, T. W., Green, R. & Balmford, A. 2015. Assessing strategies to reconcile agriculture and bird conservation in the temperate grasslands of South America. Conservation Biology, 30, 618–627. DOI: 10.1111/ cobi.12635
- Fontana, C. S., Dotta, G., Marques, C. K., Repenning, M., Agne, C. E. & Santos, R. J. 2016. Conservation of grasslands birds in South Brazil: a land management perspective. Natureza & Conservação, 14 (2), 83–87. DOI: 10.1016/j.ncon.2016.09.005
- Fontana, C. S., Reppening, M., Rovedder, & C. E.
 2009. Fauna Terrestre: Aves. In: Boldrini, I. I.
 (Ed.), Biodiversidade Dos Campos Do Planalto Das Araucárias, pp. 160–208, Brasília: MMA.
- Fontana, C. S., Rovedder, C. E., Repenning, M., & Gonçalves, M. L. 2008. Estado atual do conhecimento e conservação da avifauna dos Campos de Cima da Serra do sul do Brasil, Rio Grande do Sul e Santa Catarina. Revista Brasileira de Ornitologia, 16 (4), 281–307.
- Franz, I., Agne, C. E., Bencke, G. A., Bugoni, L., & Dias, R. A. 2018. Four decades after Belton: a review of records and evidences on the avifauna of Rio Grande do Sul, Brazil. Iheringia - Serié Zoologia, 108, 1–38. DOI: 10.1590/1678-4766e2018005
- Google Earth. 2018. Google Earth version 7.3. Retrieved on 1 June, 2018, from https://www. google.com/earth/download/gep/agree.html.
- Granzinolli, M. A. M., & Motta-Junior, J. C. 2010. Aves de rapina: levantamento, seleção de

habitat e dieta. In: Matter, S. V., Straube, F. C., Accordi, I. A., Piacentini, V. Q. & Cândido Jr., J. F. (Eds.), Ornitologia e Conservação: Ciência Aplicada, Técnicas de Pesquisa e Levantamento. pp. 167–188, Rio de Janeiro: Technical Books Editora.

- Hammer, Ø., Harper, D. A. T., & Ryan, P. 2001. PAST:
 Paleontological statistics software package for education and data analysis. Retrieved on 21 August, 2019, from http://palaeo-electronica. org/2001_1/past/issuel_01.htm
- Henwood, W. D. 2010. Toward a strategy for the conservation and protection of the world's temperate grasslands. Great Plains Research 20, 121–134.
- IBGE Instituto Brasileiro de Geografia e Estatística, 2019. São Francisco de Paula. Retrieved on 12 August, 2019, from https:// cidades.ibge.gov.br/brasil/rs/sao-franciscode-paula/panorama
- IBM Corporation Released. 2017. IBM SPSS Statistics for Windows, Version 25.0. Armonk, NY: IBM Corporation.
- Leveau, L. M., & Leveau, C. M. 2002. Uso de hábitat por aves rapaces en un agroecosistema pampeano. El Hornero, 17 (1), 9–15.
- López, C. M., Grande, J. M., & Orozco-Valor, P. M.
 2017. Unusual Concentration of Black-chested Buzzard-Eagles in Central Argentina. Journal of Raptor Research, 51 (4), 489–491. DOI: 10.3356/jrr-16-105.1
- MapBiomas, P. 2020. Coleção 4.0 da Série Anual de Mapas de Cobertura e Uso de Solo do Brasil. Retrieved on 28 January, 2020, from http:// mapbiomas.org
- Newton, I. 1979. Population Ecology of Raptors. London: T. and A. D. Poyser: p. 432.
- Oksanen, J., Blanchet, F. G., Friendly, M., Kindt,
 R., Legendre, P., McGlinn, D., Minchin, P.
 R., O'Hara, R. B., Simpson, G. L., Solymos, P.,
 Henry, M., Stevens, H., Szoecs, E. & Wagner,
 H. 2019. Vegan: Community Ecology Package.
 R Package Version 2.5-6. Retrieved on 10
 September, 2019, from https://cran.r-project.
 org/package=vegan.
- Overbeck, G. E., Müller, S. C., Fidelis, A., Pfadenhauer, J., Pillar, V. D. P., Blanco, C. C., Boldrini, I. I., Both, R., & Forneck, E. D. 2009. Os Campos Sulinos: um bioma negligenciado. In: Pillar, V. D. P., Müller, S. C., Castilhos,

Z. M. S., & Jacques, A.V. Á. (Eds.), Campos Sulinos: Conservação e Uso Sustentável Da Biodiversidade. pp. 26–41, Brasília: MMA.

- Pedrana, J., Isacch, J. P., & Bó, M. S. 2008. Habitat relationships of diurnal raptors at local and landscape scales in southern temperate grasslands of Argentina. Emu, 108 (4), 301–310. DOI: 10.1071/MU07075
- Petersen, E. de S., Petry, M. V., & Krüger-Garcia, L. 2011. Utilização de diferentes hábitats por aves de rapina no sul do Brasil. Revista Brasileira de Ornitologia, 19 (3), 376–384.
- Piacentini, V. de Q., Aleixo, A., Agne, C. E., Maurício, G. N., Pacheco, J. F., Bravo, G. A., Brito, G. R. R., Naka, L. N., Olmos, F., Posso, S., Silveira, L. F., Betini, G. S., Carrano, E., Franz, I., Lees, A. C., Lima, L. M., Pioli, D., Schunck, F., Amaral, F. R. do, Bencke, G. A., Cohn-Haft, M., Figueiredo, L. F. A., Straube, F. C., & Cesari, E. 2015. Annotated checklist of the birds of Brazil by the Brazilian Ornithological Records Committee / Lista comentada das aves do Brasil pelo Comitê Brasileiro de Registros Ornitológicos. Revista Brasileira de Ornitologia, 23 (2), 91–298.
- Pillar, V. P., Müller, S. C., Castilhos, Z. M. S., & Jacques, A.V.A. 2009. Campos Sulinos
 conservação e uso sustentável da biodiversidade. Brasília: MMA: p. 403.
- R Development Core Team. 2018. The R Project for Statistical Computing. Retrieved on 2 August, 2018, from https://www.r-project.org/
- Rio Grande do Sul. 2014. Decreto nº 51.797, de 08 de setembro de 2014. Retrieved on 16 June, 2019, from http://www.fzb.rs.gov.br/ upload/20140919104139decreto51797.pdf
- Rio Grande do Sul. 2016. Decreto nº 53.037, de 20 de maio de 2016. Retrieved on 25 June, 2018, from https://www.sema.r s.gov.br/unidadesde-conservacao-2016-10
- Sergio, F., Newton, I., & Marchesi, L. 2005. Conservation: Top predators and biodiversity. Nature, 436, 192. DOI: 10.1038/436192^a
- Shrag, A. M., Zaccagnini, M. E., Calamari, N., Canavelli, S.2009. Climate and land-use influences on avifauna in central Argentina: Broad-scale patterns and implications of agricultural conversion for biodiversity. Agriculture, Ecosystems and Environment, 132, 135–142. DOI: 10.1016/j.agee.2009.03.009

- Sick, H. 1997. Ornitologia Brasileira. Rio de Janeiro: Nova Fronteira. p. 862.
- Voss, W., Petry, M. V., & Sander, M. 1998. Aves do Parque Nacional de Aparados da Serra. São Leopoldo: UNISINOS: p. 13.
- WikiAves. 2019. Rio Grande do Sul. Retrieved on 1 May, 2019, from https://www.wikiaves.com. br/estado_RS
- Zilio, F., Bolzan, A., de Mendonça-Lima, A., da Silva, C. O., Verrastro, L., & Borges-Martins, M. 2013. Raptor assemblages in grasslands of southern Brazil: species richness and abundance and the influence of the survey method. Zoological Studies 52 (1), 1–9. DOI: 10.1186/1810-522X-52-27
- Zurita, G. A., Rey, N., Varela, D. M., Villagra, M., & Bellocq, M. I. 2006. Conversion of the Atlantic Forest into native and exotic tree plantations: Effects on bird communities from the local and regional perspectives. Forest Ecology and Management, 235, 164–173. DOI: 10.1016/j. foreco.2006.08.009

Submitted: 14 May 2020 Accepted: 24 August 2020 Published on line: 24 August 2020 Associate Editor: Sara Almeida